

Abu Dhabi **Global Environmental Data Initiative**

Facilitating a sustainable future. Local to Global.

Dec 2013





مبادرة أبوظبي العالمية للبيانات البيئية Abu Dhabi Global Environmental Data Initiative





Background Bridging the Data Gap

- Issue: Feb 2002 Environmental Sustainability Index ranked UAE **141 from 142 countries** - UAE had limited readily accessible, accurate or relevant environmental and societal data
- Response: AGEDI launched in Sept 2002 by H.H. Sheikh Khalifa bin Zayed Al Nayhan (President of UAE) at the World Summit on Sustainable Development, Johannesburg
- **Goal**: to address the gap in environmental data within and between developed and developing countries, particularly in the Arab region






Partnership

The first Arab Region Type IN Initiative explained

- Established as a Type II partnership joint venture between Environment Agency (EAD) – Abu Dhabi & United Nations **Environment Programme (UNEP)**
- Type II Partnership Initiative: Partnerships for Sustainable **Development.** Voluntary partnerships and initiatives to implement Agenda 21 and the Millennium Development goals
- AGEDI principles and objectives are in accordance with Rio Declaration principles, Chapter 8 & 40 of Agenda 21
- UNEP-EAD partnership is central to AGEDI first of its kind in the Arab region
- Gives responsibility for EAD to the Arab world, as well as exposure and credibility regionally and internationally







Milestones

Facilitating a sustainable future.



2004: Inclusion of Abu Dhabi
 State of the Environment
 Reporting into AGEDI process

2006: 9 Environmental
 Sector Papers
 published

2006

2002

2004

Sept 2, 2002
AGEDI launched @ WSSD,
Johannesburg

2006: First web based
 reporting in Region: SoE
 Report for Abu Dhabi





مبادرة أبوظبي العالمية للبيانات البيئية Abu Dhabi Global Environmental Data Initiative

- 2009: SoE Report Abu Dhabi
 Published
- 2009: Hosted Global Meeting on Environmental Information Networking

- 2012: Blue CarbonDemonstration Project
- 2012: Local National & Regional Biodiversity Rapid Assessment
- 2013: Local, National & Regional NRT
- 2013: Arabian Atlas of Our Changing Environment with UNEP

2010

- $2013 \rightarrow$
- 2010: Review of State of the Environment Report Abu Dhabi & Sector Papers
- 2010: Environmental Outlook
- * 2011: Eye on Earth Summit & inception of 8 Special Initiatives



2008





Accomplishments

Key Role – Accessibility | Assessment | Capacity Building

Abu Dhabi State of the Environment Report

Provides a comprehensive environmental information baseline to assist in shaping environmental policy, awareness and management decisions in Abu Dhabi

Sector Papers

Released in 2006 & 2009: providing the basis of the State of the Environment Assessment Framework (SOE)

AGEDI Geo Portal

Supporting EAD to create a central online access point for environmental data in Abu Dhabi

Environmental Atlas of Abu Dhabi Emirate

In collaboration with EAD, publication of a unique reference atlas detailing the story of the Abu Dhabi Emirate's environment through anecdotes, facts, statistics and supporting cartographical maps from historical times to present day







Accomplishments

Key Role – Accessibility I Assessment I Capacity Building

Eye On Earth Summit 2011

International inaugural 3.5 day summit on the sharing of environmental and societal data across networks, borders and regions to improve a more sustainable world

- Eye on Earth Summit Declaration endorsed by 48 countries
- 8 Special Initiatives 3 foundational, 5 thematic

Abu Dhabi Environmental Performance Index (AD-EPI)

Assessment report of data and indicators critical for understanding the current environmental baseline in Abu Dhabi, as well as political and strategic planning and goal setting 2002 – ranked 141; 2012 – ranked 77.

Rapid & Systematic Climate Change Impacts, Vulnerability & **Adaption Assessment: Phase I**

A comprehensive foundation for future Regional cooperation around these issues, identified the many impacts and potential mitigation paths forward, and identified









Outcomes

Narrowing the Environmental Data Gap

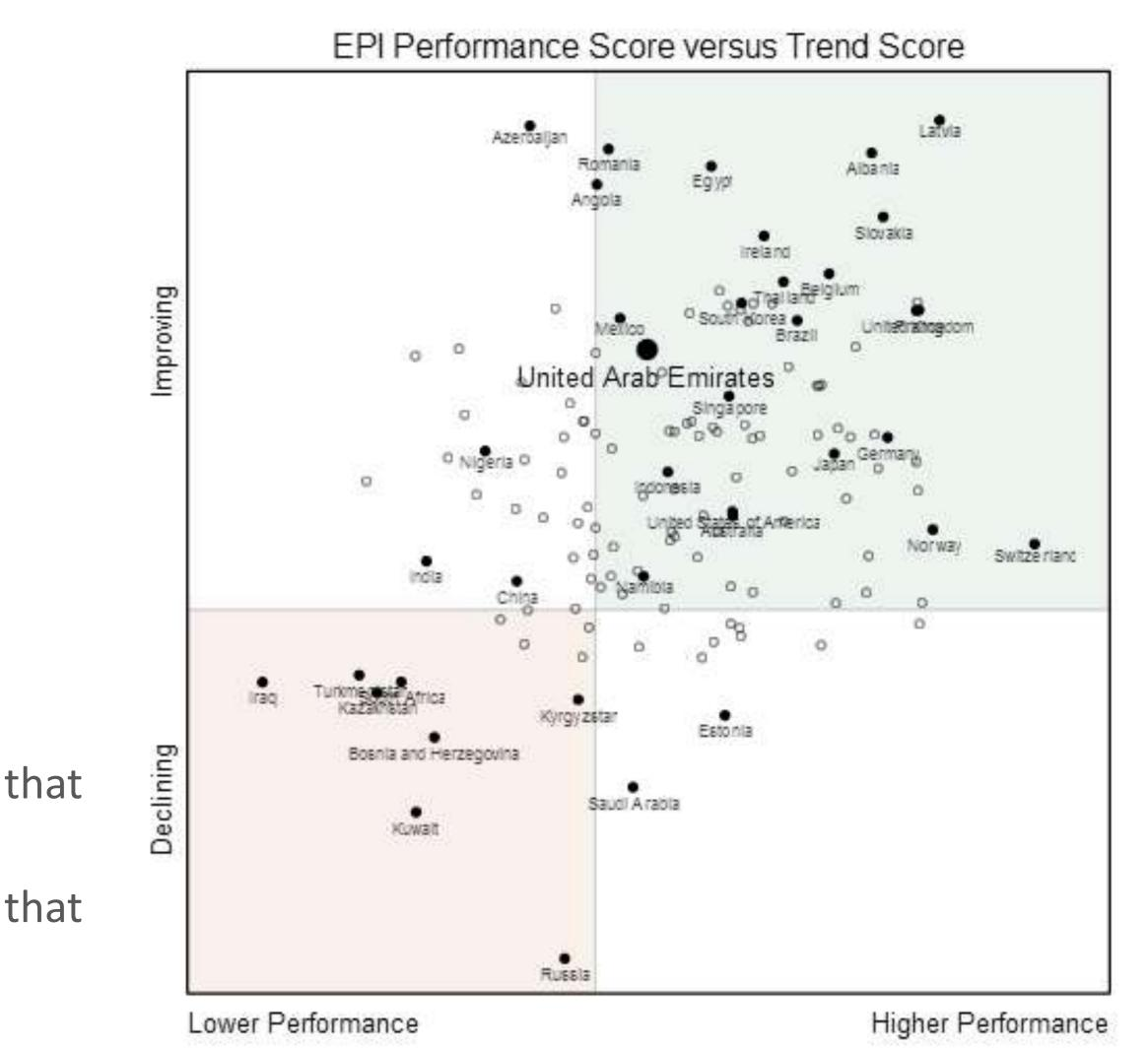
Environmental Performance Index (EPI)*

- 2002: Ranked 141 from 142 participating countries
- 2012: Ranked 77 from 132 participating countries
- 2012: 27th of overall improvement in last decade
- 2012: **2nd most improved** in the Middle East North Africa region

Ecological Footprint /Index*

- 2010: The Living Planet Report, the report showed that the Ecological Footprint per person was 10.68
- 2012: The Living Planet Report, the report showed that the Ecological Footprint per person was 8.88

Source: 1. http://epi.yale.edu/sites/default/files/downloads/Summary_Final-%200nlineV3_1.pdf 2. http://www.footprintnetwork.org/en/index.php/GFN/page/trends/unitedarabemirates/





Outcomes

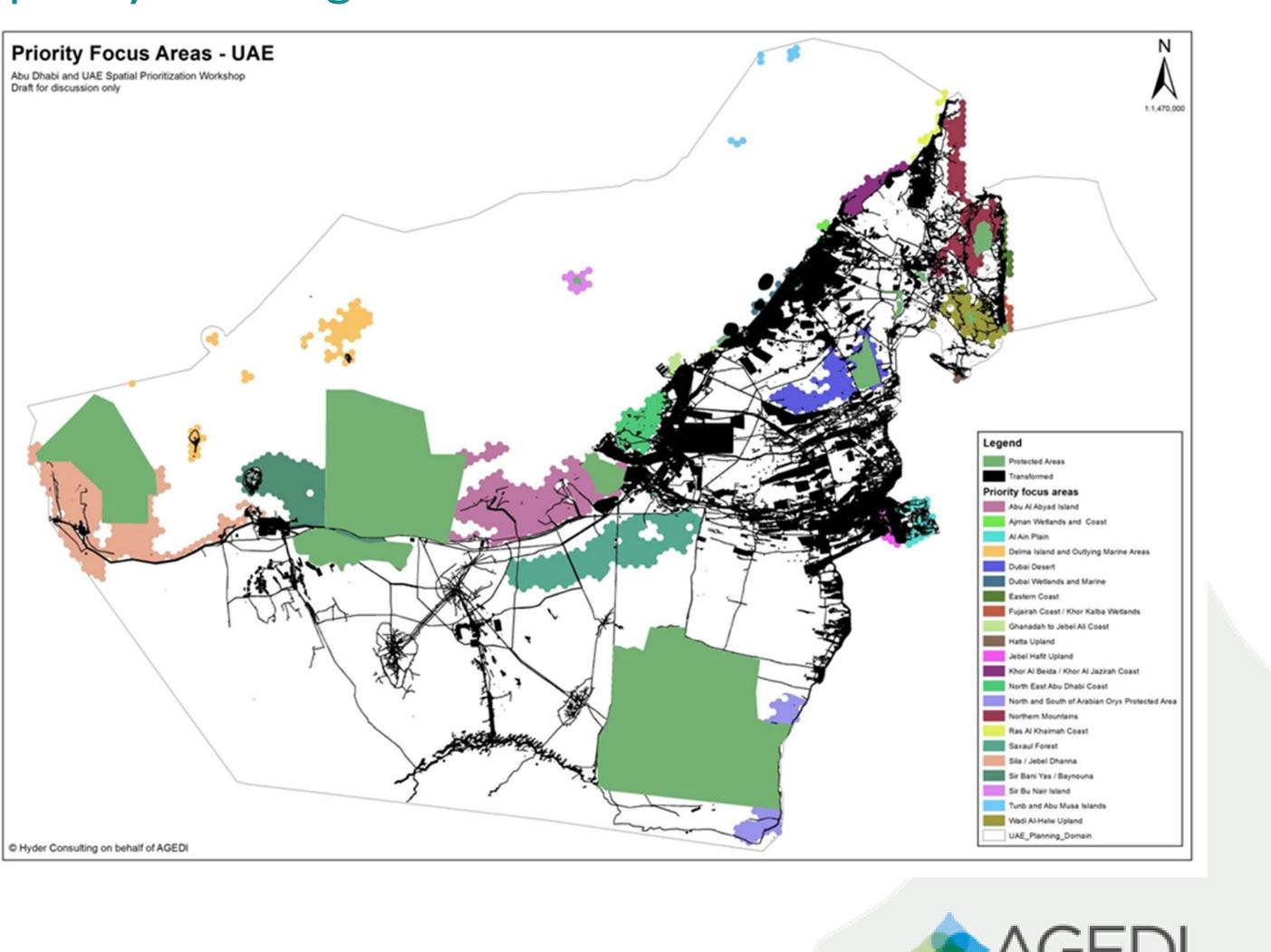
Key Products – Data I Assessment I Capacity Building

Local National & Regional Biodiversity Rapid Assessment

- 12mth project using Systematic Conservation Planning framework for assessment
- Identified which terrestrial and marine ecosystems most under pressure, how well they are represented in protected areas, and where the spatial priorities should be for conservation implementation in Abu Dhabi, United Arab Emirates (UAE) and the Arabian Peninsula
- Local & National Final reports complete
- Regional to be finalised in April 2013

Next steps:

Capacity Building at local, national and regional levels for Systematic Conservation Planning monitoring and assessments to be integrated into organisational work plans





Commitment for 2013

EAD | Local | Regional Engagement & Facilitation

National Reporting Toolkit

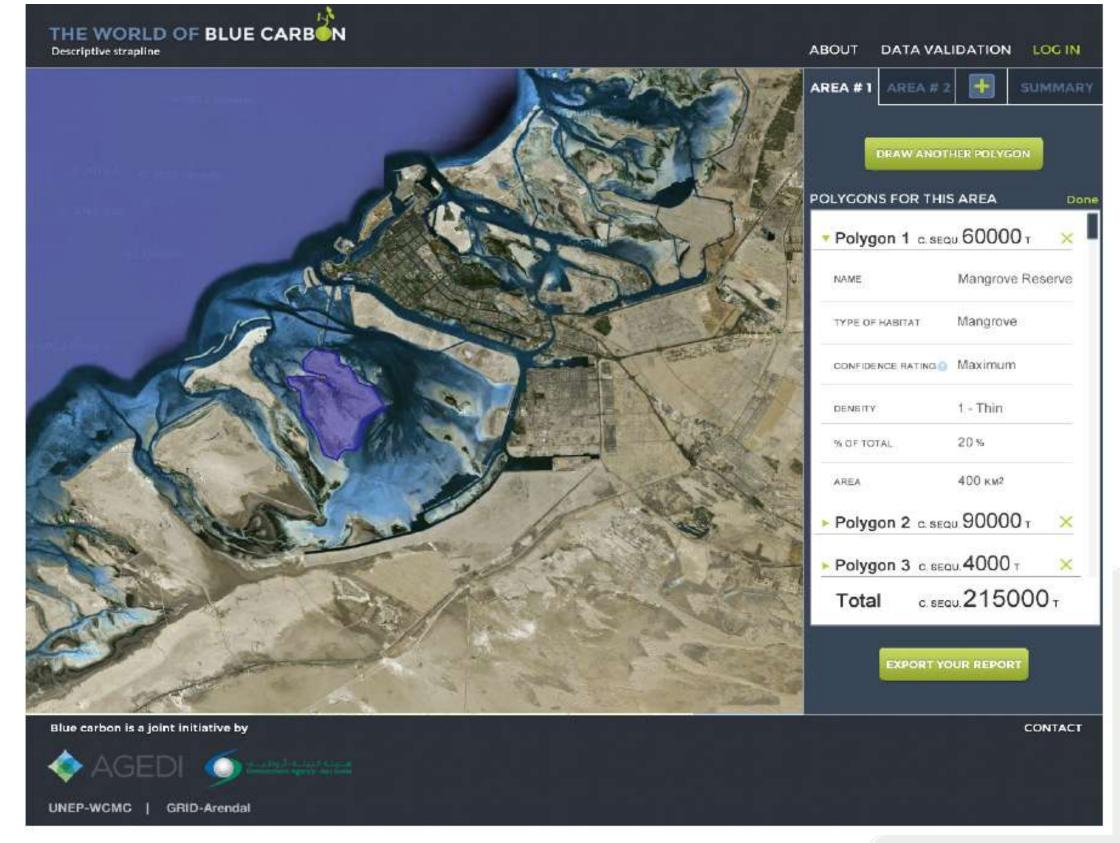
Online reporting application that provides users with capablities to upload data and edit reports. Phase I: within EAD – final stages of 'proof of concept' Phase II & III in collaboration with 3 – 6 countries in the Arabian Peninsula to develop a digital country level SOER

Blue Carbon Demonstration Project

Investigates the carbon and coastal ecosystems services and its potential contribution to climate change mitigation efforts, Five key assessment components: Scientific, Geographic, Ecosystem Services, Policy, Carbon Finance Feasibility

Publication of Environmental Outlook of Arab Region (EOAR) in Arabic

A comprehensive policy-relevant environmental assessment report for the Arab region. To be released January 2014.







Commitment for 2013 Local EAD

Rapid and Systematic Climate Change Impacts, Vulnerability and Adaptation Assessment for Local, National & Regional

12 sub-projects over a 4 year period; 2 local, 3 national and 7 regional projects across 5 strategic themes regional modelling, socio-economic, biodiversity, water resources and coastal zones

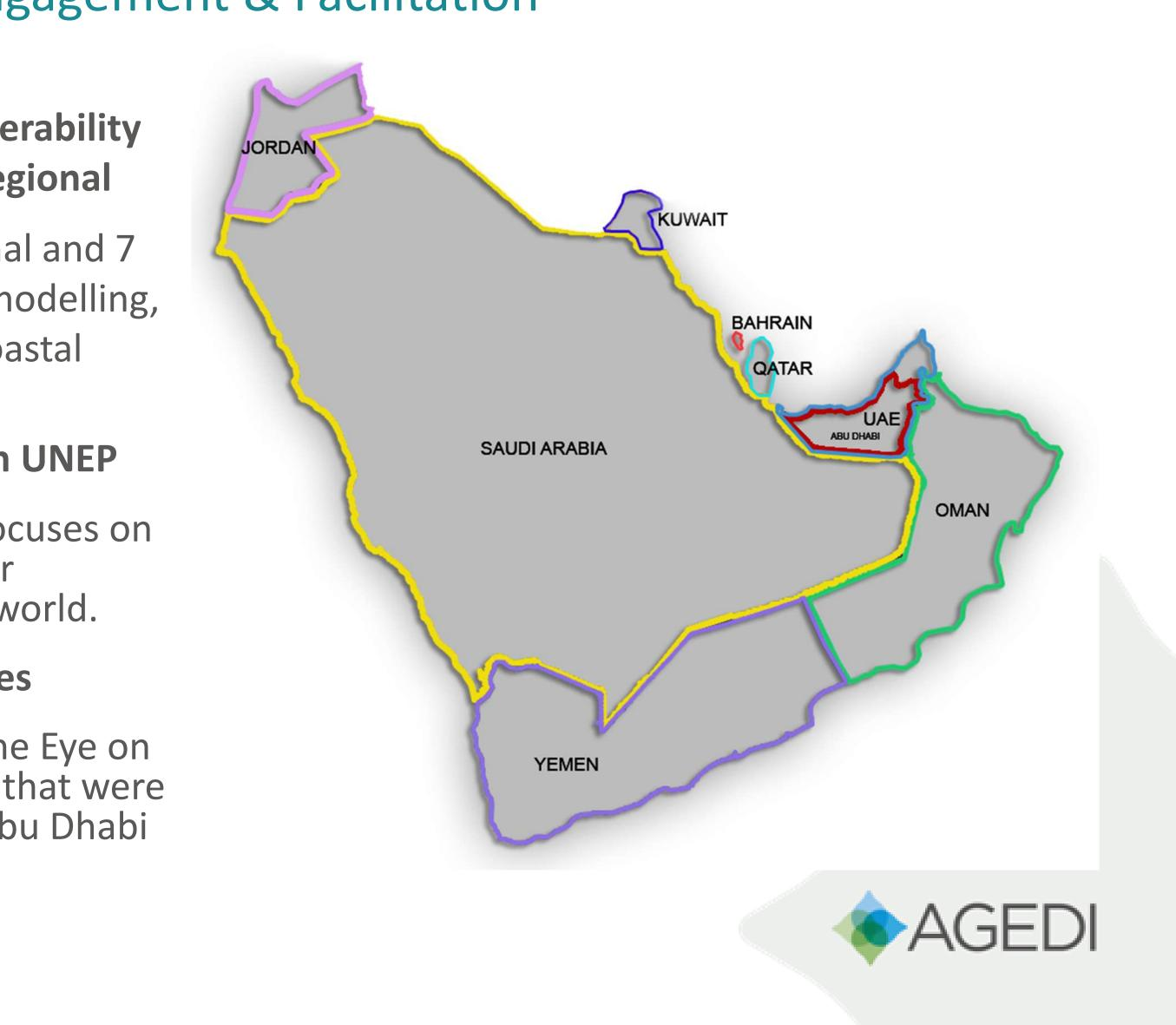
Arab Region: Atlas of Our Changing Environment with UNEP

Launched 10 Dec 2013: An Atlas of the region that focuses on the impact of human activities on land, water, and air throughout the 22 countries that make up the Arab world.

Facilitation of the eight Eye on Earth Special Initiatives

Continuation of the facilitation and development of the Eye on Earth community through the eight Special Initiatives that were announced at the inaugural Eye on Earth Summit in Abu Dhabi December 2011.

Regional | Global Engagement & Facilitation



AGEDI Facilitation

Regional & Global Commitment

- UNEP EAD Partnership renewed March 2013
- Strengthening partnership with UNEP Regional Office of West Asia (RoWA)
- Integrated Environmental Assessment Workshop

with Center for Environment and Development for the Arab Region and Europe (CEDARE) & RoWA

Phase II & III: National Reporting Toolkit (NRT)

the NRT to other developed countries

UNEP Live

State of Environment under review

Global Network of Networks (GNON) Special Initiatives

System of Systems (GEOSS), while supporting the development of emerging and planned regional information networks in developing countries (the Arab region and Africa)



- Dec 2013: Over 40 regional participants for a 4 day capacity building workshop for the NRT in partnership
- Incorporating 3-6 countries in the Arab region to develop their own online reporting application. Expanding

Web-based platform to promote access to and use of environmental information and data for keeping the

Connecting key existing networks such as Europe's EIONET, the AfricaEIN, the Global Earth Observations



AGEDI Facilitation

Regional & Global Commitment

Strengthen the Eye on Earth Community

Since July 2012: Monthly Special Initiative stakeholder engagement web-ex calls encourage and optimise the sharing of knowledge and information

- July 2013: Eye on Water Security Meeting: Stockholm, Sweden.
- Sept 2013: Eye on Access for All Meeting: Washington DC, USA.
- Oct 2013: Eye on Environmental Education Meeting: Manama, Bahrain
- Nov 2013: Eye on Disaster Management Meeting: Geneva, Switzerland
- Nov 2013: Eye on Community Sustainability & Resiliency Meeting: Paris, France
- Dec 2013: Eye on Biodiversity Meeting: Ankara, Turkey
- Administer & Monitor Special Initiative Seed Funding Projects

9 projects across the globe were selected for seed funding from the Eye on Earth stakeholder submissions. Projects were selected based on their regional or 'South' impact, implementable with measurable results in reasonable timeframe and idenitified as compelling and common need across EoE community.











Supporting Partner Activity

Projects | Facilitation | Contribution

- Wind and Solar Energy Atlas- Masdar Institute
- **Global Green Growth Initiative (GGGI)** DECC, MoFA
- **EWS-WWF** UAE Ecological Footprint Initiative
- **Global Footprint Network** Letter of Agreement and associated GFN services to the UAE
- **Blue Forests Project** Global Environment Facility
- **National Geographic** Great Nature Project
- Core Secretariat Member Arab Region Data Working LAS
- Core Secretariat member Eye on Earth Alliance
- GFN Standards Committee member Global Footprint Network







Partnerships

Local I Regional I International

- EWS-WWF I ADSIC I Masdar Institute
- Ministry of Environment & Water
- Ministry of Foreign Affairs Directorate of Energy & Climate Change •
- UNEP Regional Office of West Asia
- League of Arab States / I CAMRE CEDARE
- Global Footprint Network | European Environment Agency UNEP World Bank I Global Environment Facility (GEF) National Geographic I UNEP-World Conservation Monitoring Centre (WCMC) Group of Earth Observations (GEO) | World Resource Institute (WRI)







AGEDI: our horizon

'Integrator of Environmental Data & Information'

LOCAL:

Facilitate wise environmental decision making through enhanced data collection, assessment, management, analysis and dissemination

REGIONAL:

- Support 'best-impact' access and application of data and information for decision making by delivering capability and capacity building of developing countries and emerging economies
- Facilitate achievement of the Rio+20 and Millennium Development Goals for the region as a key integrator of environmental and societal data.

INTERNATIONAL:

Enhance global strategies and mechanisms of data access, acquisition and dissemination as a leading and respected international partner









AGEDI.ae info@agedi.ae





مبادرة أبوظبت العالمية للبيانات البيئية Abu Dhabi Global Environmental Data Initiative

